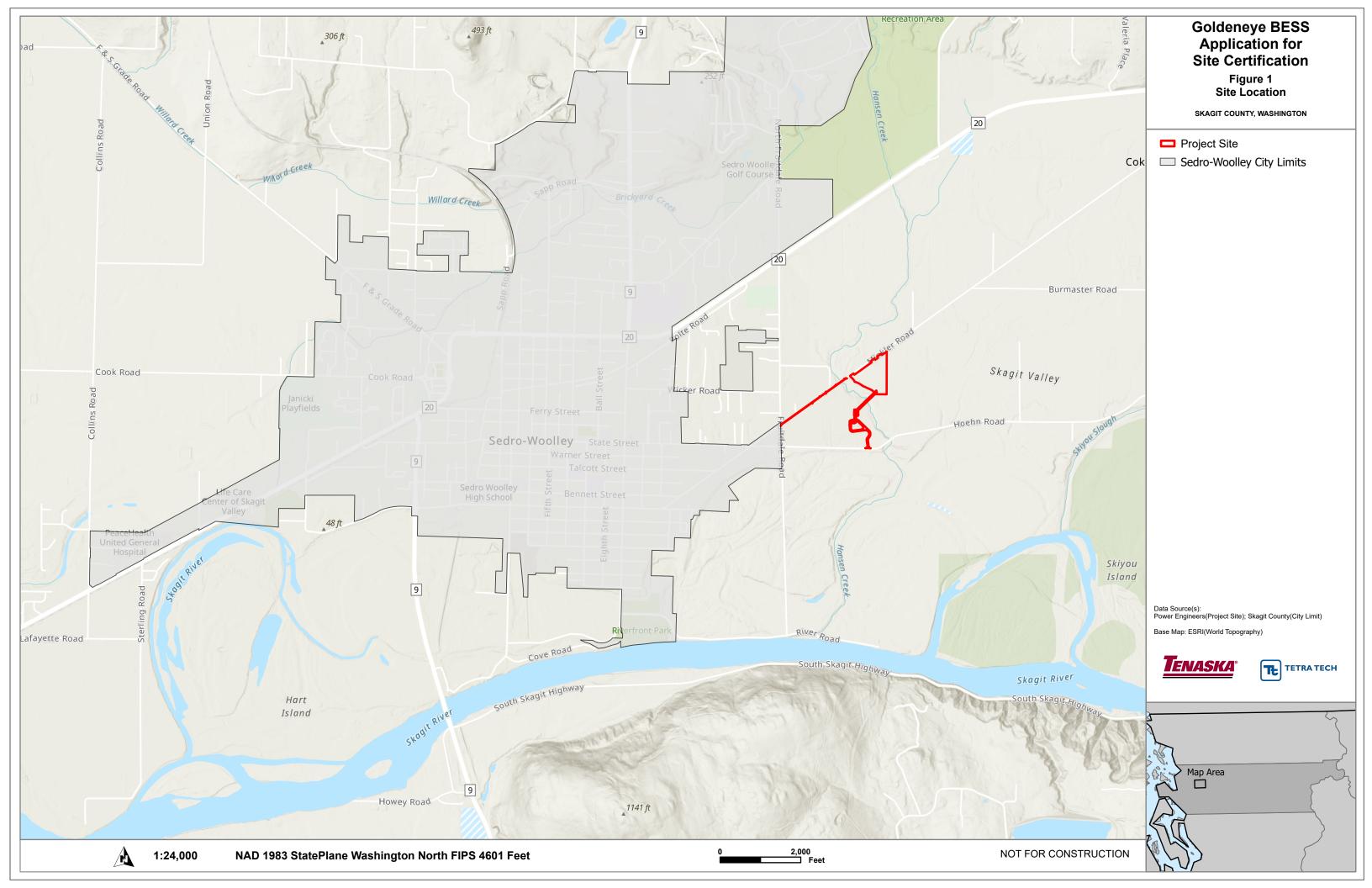
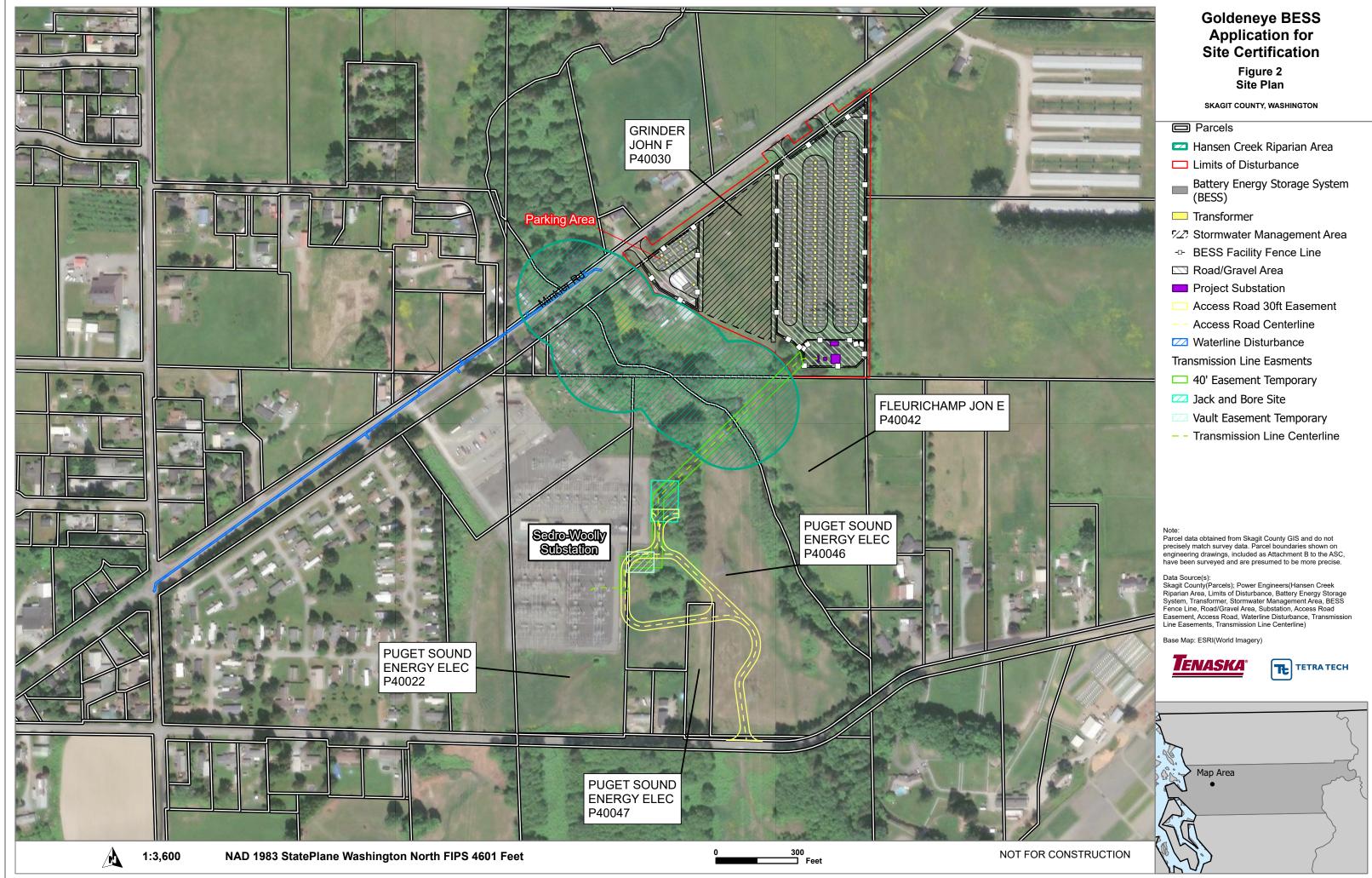
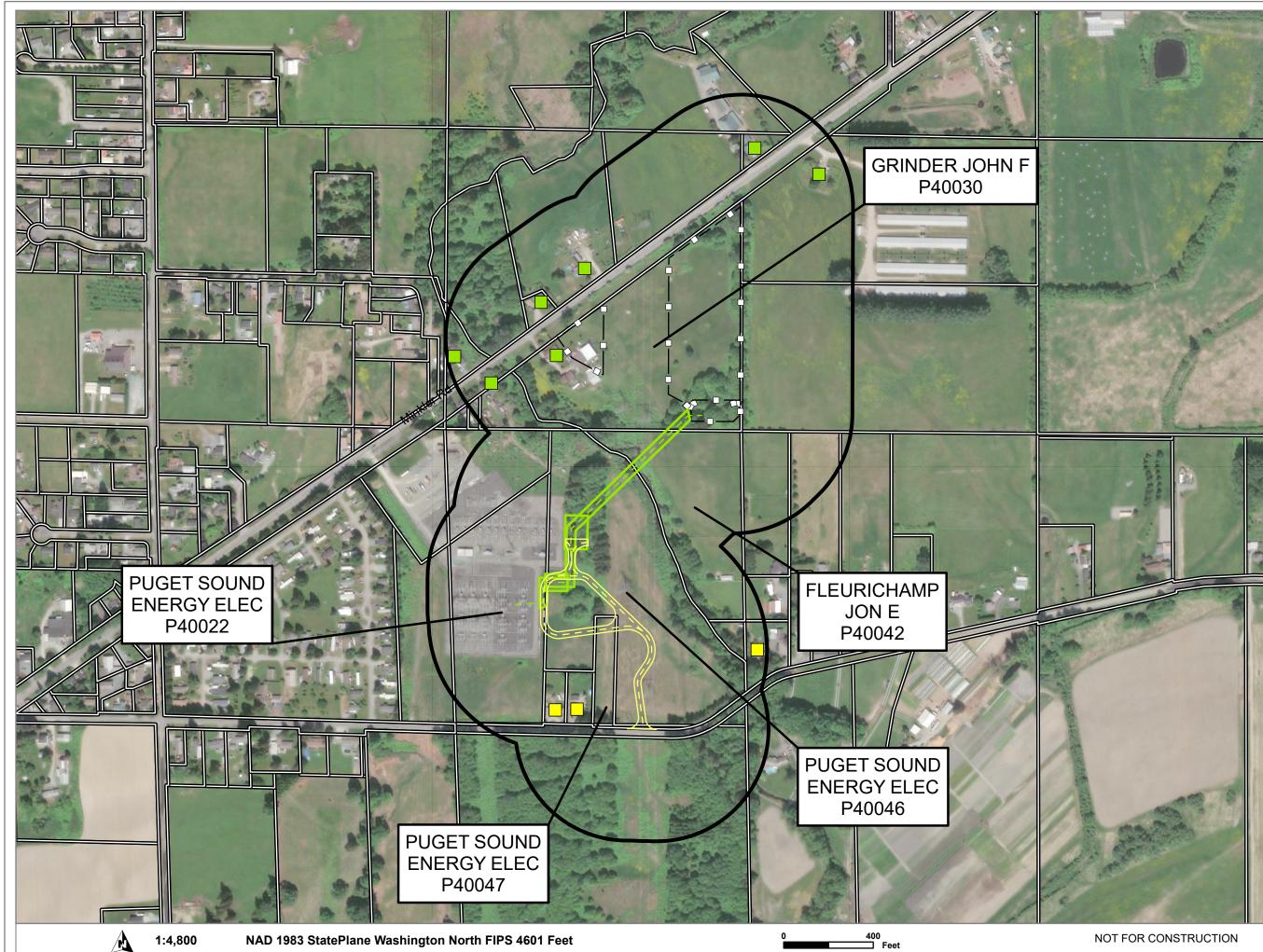
ATTACHMENT A: FIGURES









Goldeneye BESS Application for Site Certification

Figure 3 Residence Map

SKAGIT COUNTY, WASHINGTON

- Residence within 500ft of BESS Facility Fence Line (7)
- Residence within 500ft of Transmission Right-of-Way and/ or Edge of Access Road (3)
- Project 500ft Buffer
- Parcels

- --- BESS Facility Fence Line
- Access Road 30ft Easement
- Access Road Centerline
- Transmission Line Right-of-Way
- - Transmission Line Centerline

Note: Parcel data obtained from Skagit County GIS and do not precisely match survey data. Parcel boundaries shown on engineering drawings, included as Attachment B to the ASC, have been surveyed and are presumed to be more precise.

Data Source(s): Tetra Tech(Residence Locations, Project 500ft Buffer); Power Engineers(BESS Fence Line, Access Road Easement, Access Road, Transmission Line Right-of-Way, Transmission Line); Skagit County(City Limit)

Base Map: ESRI(World Imagery)





	6.
5	\sim
1	
	2
Map Area	
Map Area	Jon S
	<
Kr.	
	}
	(